

Coast Guard

Garde côtière canadienne



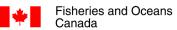
APPENDIX B1: SITE LOCATION AND PHOTOGRAPHS



Figure 1: LL 1411 The Narrows Shoal East 45°15'11.00"N, 78°55'38.00"W



Figure 2: LL1411 The Narrows Shoal East



Pêches et Océans Canada

Canadian Coast Guard Garde côtière canadienne



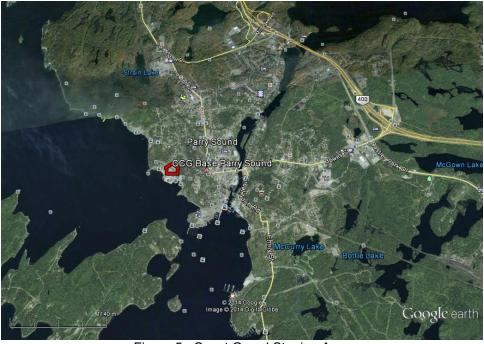
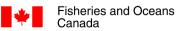


Figure 5: Coast Guard Staging Area CCG Base Parry Sound 28 Waubeek St. Parry Sound, ON P2A 1B9 45°20'38.93"N - 80°2'34.46"W



Figure 6: Coast Guard Staging Area



Pêches et Océans Canada

Canadian Coast Guard

Garde côtière canadienne





Figure 7: LL1411 Existing Nav-aid (to be removed)

Pêches et Océans Canada

Canadian Coast Guard

Garde côtière canadienne





Figure 8: LL1411 Showing Existing Tower and Foundation Before Failure