

Canadian Coast Guard

Garde côtière canadienne



APPENDIX B1: SITE LOCATION AND PHOTOGRAPHS

Canadian Coast Guard



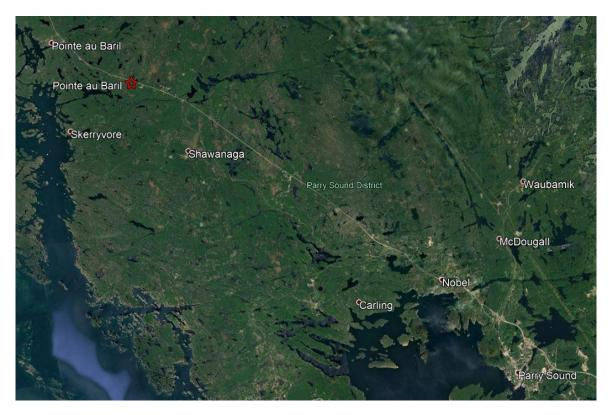


Figure 1: Site Location $45^{\circ}33'50.00"N~80^{\circ}19'18.00"W$



Figure 2: Site Location 2

Canadian Coast Guard





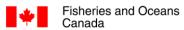
Figure 3: Site Layout

Canadian Coast Guard





Figure 4: Site Layout Highlighting Fenced Area

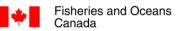


Canadian Coast Guard





Figure 5: Operational radio equipment building [Right]. Old Generator Building [Left] (To be demolished at start of project)



Canadian Coast Guard





Figure 6: Abandoned Tower foundation to be demolished



Canadian Coast Guard





Figure 7: Existing fencing along South side of compound. (To be extended one panel [~12ft] towards hydro pole)