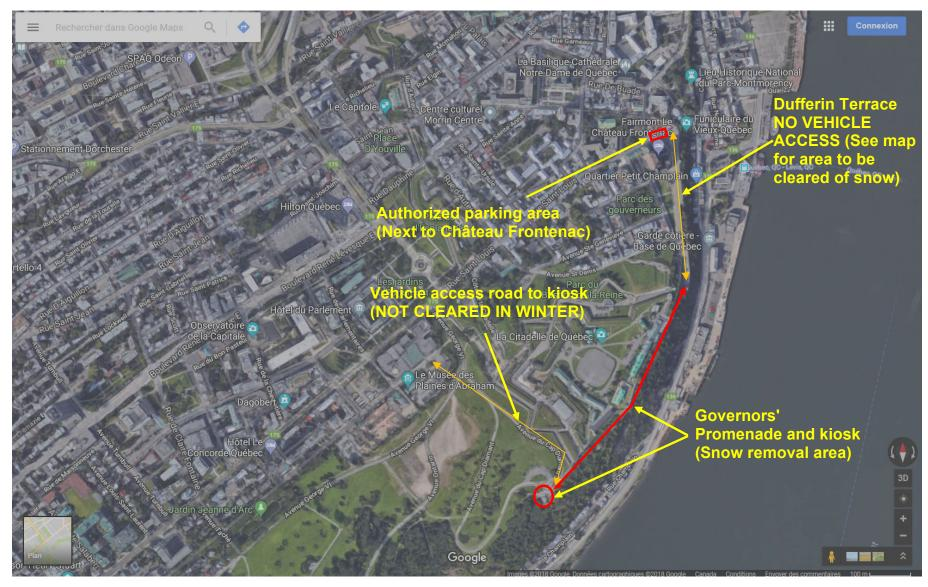
## SITE MAP, FIGURES AND IMAGES



Location of work and access to the site

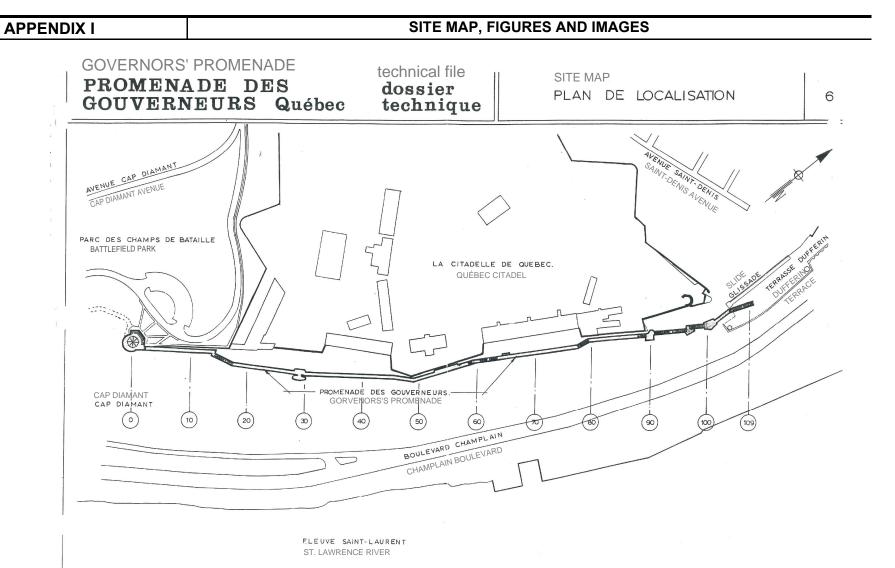
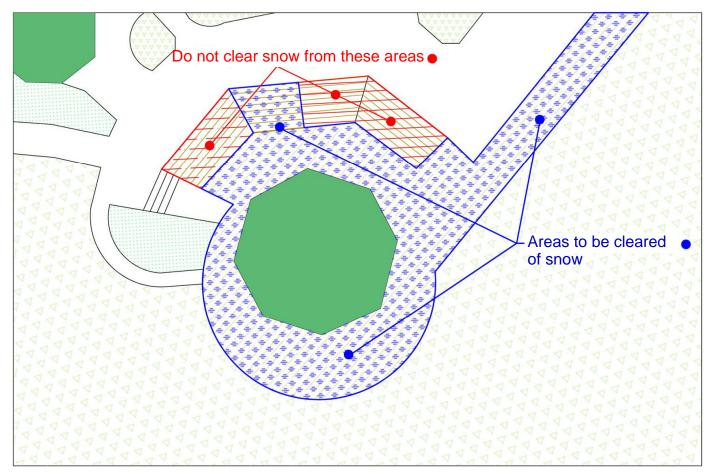


Figure 1: Map of Governors' Promenade to be cleared of snow (from 0 to 109)



**Figure 2**: Close-up of the area to be cleared around the kiosk located at the end of the promenade (Marker 0 on the promenade map).



Image 1: Governors' Promenade kiosk